

## **ALACHUA COUNTY FOREVER** Land Conservation and Management Program 10-Year Plan (2023-2032)

Land Conservation and Management Program





# Andi Christman

## **THE MISSION**

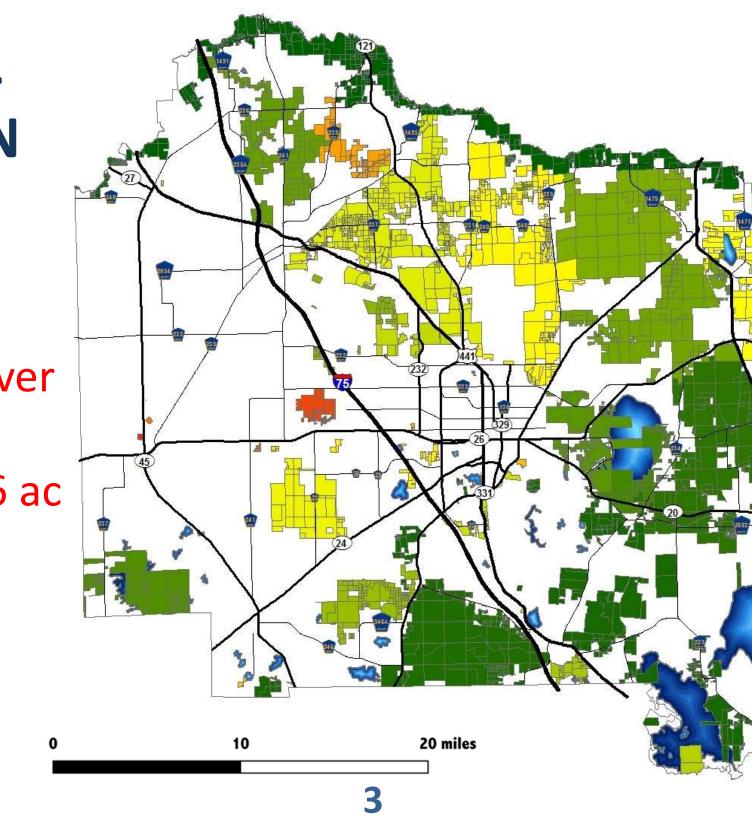
The mission of ACF is to acquire, improve, and manage environmentally significant lands that protect water resources, wildlife habitats and natural areas suitable for resource-based recreation.



## THE ORIGINAL CONSERVATION PRIORITIES

Alachua County Forever Project Areas unacquired = 156,276 ac

Ν



Leg	end					
ACF	ACF Projects					
REP	REPA, projname					
	8.96, Santa Fe River					
	8.18, Lochloosa Forest-Levy Prairie Connector					
	7.96, Barr Hammock-Levy Prairie					
	7.87, Lochloosa Creek Flatwoods					
	7.73, Lochloosa Slough Flatwoods					
	7.51, East Newnans Lake					
	7.47, Watermelon Pond					
	7.42, Lake Forest Creek					
ξ	7.4, Mill Creek					
	7.36, Austin Cary Flatwoods					
	7.29, Northeast Flatwoods					
	7.29, San Felasco Additions					
	7.18, Kanapaha Prairie					
	7.13, Lake Tuscawilla					
	7.04, McCormick Island					
	6.98, Millhopper Flatwoods					
	6.98, Paynes Prairie Additions					
	6.93, Burnette Lake					
	6.93, Hickory Sink					
	6.87, Lake Santa Fe					
	6.58, Buck Bay Flatwoods					
301	6.29, Gainesville Archipelago					
	6.22, Southeastern Bat Maternity Caves					
	6.07, High Springs Park					
	5.93, Lizzie Robinson					
	5.8, Renaissance Park					
	5.62, Sugarfoot Sink					
	5.38, Beville Creek					
	5.22, Hasan Flatwoods					
	5.02, T.L. Weeks-Oakey Woods Tract					
	4.93, Hartman-Mackey Tracts					
	4.29, Morningstar Ranch					
	3.5, City of Newberry Wellhead					
	3.49, N.E. Park Additions					
	<null>, Micanopy Native American Heritage Preserve</null>					
	<null>, Serenola Forest</null>					
	<null>, Fletcher's Pine Hill Forest</null>					
-Arri -	<null>, Matheny Tract</null>					
	<null>, Shotgun Hole</null>					
	CountyBoundary					
	Lakes					

## LAND CONSERVATION AND MANAGEMENT PLAN

- Update on the 3-5 Year Plan (presented in 2021 & 2022):
- PLANNING FOR A 10-YEAR WSPP SURTAX CYCLE AND BEYOND
  - ✓ Acquisition Targets
  - ✓ Infrastructure Needs
  - ✓ Future Positions and Equipment
    - Midyear FY23 or FY 24 onward-at budget cycles
  - Potential growth associated with ongoing and future acquisitions and Agricultural Protection Program.





## WILD SPACES PUBLIC PLACES 2016 - ACQUISITIONS

Property	<b>Closing Date</b>	Acreage	Land Cost	Partner Ac.	Partner Cost	Partner
Millhopper Flatwoods - Weiss	09/25/18	462.72	\$2,835,052.41	245.00	\$1,500,000.00	CoG
Paynes Prairie - Serenola	12/03/18	103.21	\$2,997,965.76	7.72	\$225,000.00	ACT
Lochloosa Slough - Fox Pen	01/15/19	383.35	\$876,491.51	194.49	\$444,685.48	ACT
Lake Tuscawilla - Franklin Crates	06/25/19	162.29	\$313,796.83			
Watermelon Pond- J. Kinnard	07/09/19	49.30	\$221,850.00			
Watermelon Pond-R&D Kinnard	07/09/19	15.00	\$67,500.00			
Wolfsheimer-Levy Pasture	07/11/19	106.89	\$290,873.34			
Buck Bay Flatwoods-Raydient	11/15/19	173.17	\$727,309.80			
Lochloosa Slough Flatwoods-Slough	12/12/19	1,861.15	\$4,821,882.00			
Lochloosa Connector - Smith & Smith	12/20/19	14.98	\$0.00		DONATION	
Lochloosa Connector - Stephens	05/22/20	14.19	\$0.00		DONATION	
Lake Santa Fe - Johnson	06/05/20	286.74	\$2,265,246.00			
Lochloosa Creek-White Pond	09/18/20	29.99	\$104,975.50			
Lake Santa Fe - Padgett	11/06/20	299.93	\$583 <i>,</i> 705.93			
Austin Cary - Weyerhaeuser Parcel E	01/15/21	1,250.66	\$3,371,104.00			
				447.21	\$2,169,685.48	TOTAL

## WILD SPACES PUBLIC PLACES 2016 - ACQUISITIONS

Property	Closing Date	Acreage	Land Cost	Partner Ac.	Partner Cost	Partner
Santa Fe River – Lundgren	6/2/21	236.24	\$0.00		DONATION	
Watermelon Pond – Warny	3/3/21	79.42	\$0.00		DONATION	
Lake Santa Fe – Jefferson	12/8/21	292.48	\$1,311,117.64			
Santa Fe River – Hitchcock						
Conservation Easement	12/30/21	2,265.46	\$5,627,944			
Lochloosa Slough – Fox Pen						
Connector	1/14/22	3,996.67	\$10,588,781.50			
Lake Santa Fe – Butler	2/04/22	1.01	\$2,525.00			
Santa Fe River Brown CE	4/28/2022	400.14	\$480,166.00			
Lochloosa Connector - Brown	8/26/22	605.27	\$1,539,806.88			
Barr Hammock – Carr Family	11/28/22	33.411	\$227,113.95			
Barr Hammock – A. Carr	11/28/22	36.247	\$461,896.61			
Barr Hammock – Mc Nab	11/28/22	6.112	\$60,019.84			
Lake Santa Fe - Brooks	12/9/22	2.58	\$11,000.00			
27 ACQUISITIONS	TOTAL	13,168.61	\$39,788,124.50	447.21	\$2,169,685.48	



## WILD SPACES PUBLIC PLACES 2016-2022: ACQUISITION SUMMARY

	<b># of Properties</b>	Acreage	Land Cost
WSPP Acquisitions, 2016 to 2022	27	13,168.61	\$39,788,124
Acquired Lands Due Diligence			\$1,745,695
In Progress Lands Due Diligence			\$301,603
<b>TOTAL SPENT 2016-2022</b>			\$41,835,423

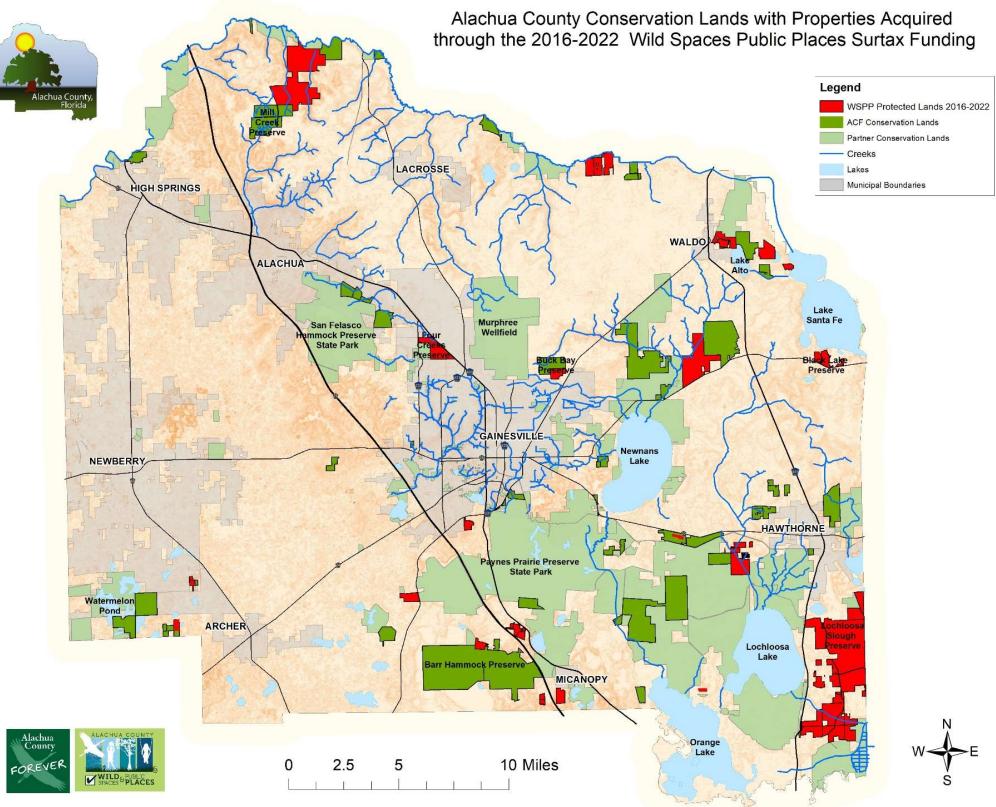
## Average Acquisition Cost = \$3,177 per acre\*

\* Includes Fee Simple, Conservation Easements, and Donations.



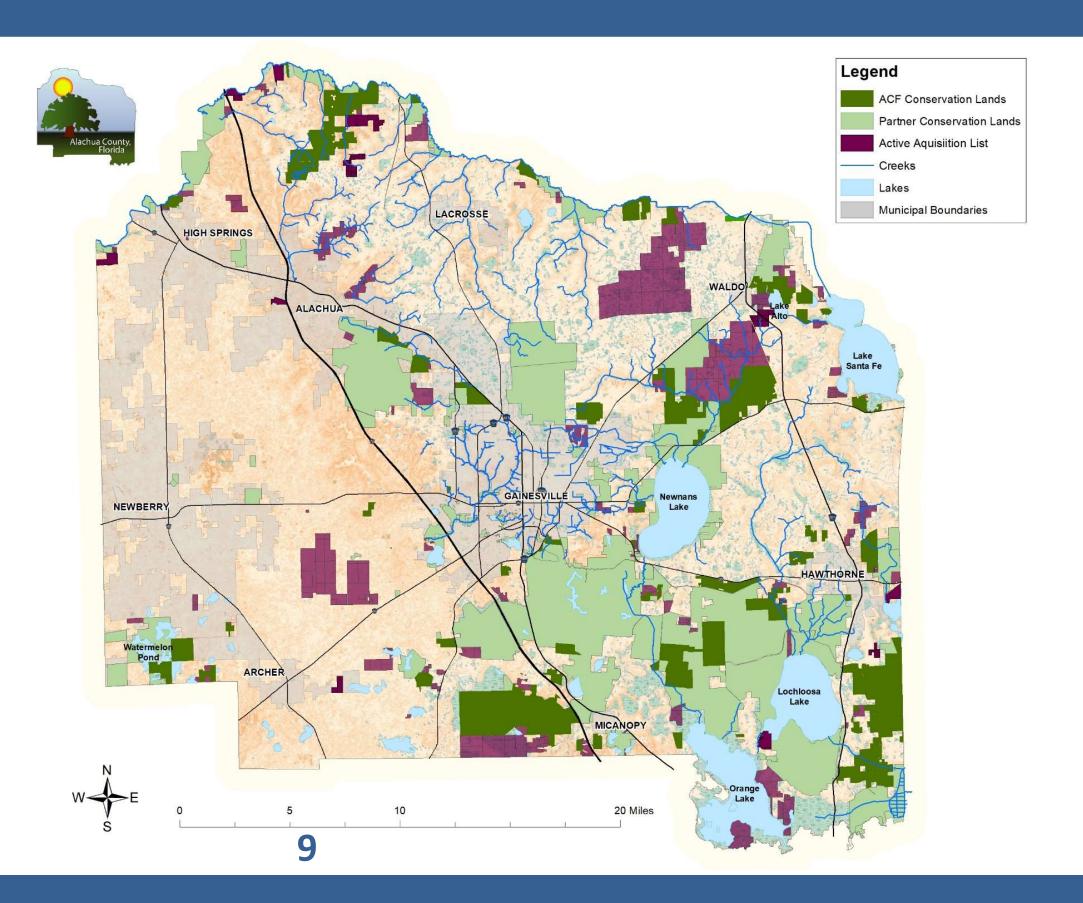
## **ACQUISITION SUCCESSES**

## **Total Acres** acquired to date = 32,687



## ACTIVE ACQUISITION LIST

# Currently = 40,380 acres





## **CURRENT ACQUISITION PROPERTIES**

	<b># of Properties</b>	Acreage
Closing Phase (Under Contract)	3	490
Negotiation Phase (Appraisals completed)	4	5,103
<b>Pre-negotiation Phase</b> (pre-appraisal)	19	7,654
		13,247





### **Potential Land** Cost

### \$1,598,064

### \$16,225,053

### \$24,335,957

### \$42,159,074

## **WSPP SURTAX PROGRAMS 2023-2032 BIG PICTURE**

- Projected total 10-Year WSPP surtax funds = \$194M\*
  - \$6M off the top to Municipalities for WSPP projects
  - Percentage Allocation Needed for County WSPP Programs

### **Conservation Lands 10-Year Plan**

- Conservation Land Acquisition
  - ACF Conservation Lands
  - Agriculture Protection Program
- Infrastructure Development
- Preserve Operation & Maintenance

### **Parks and Open Space Master Plan**

- Active Park Improvements
- New Active Park Acquisition

Alach • Active Park Operation & Maintenance Florida

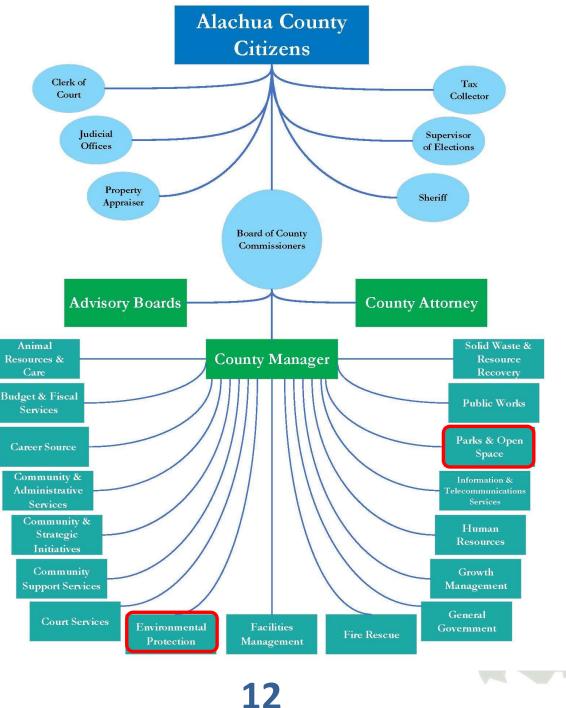
\* Estimate provided by OMB, projections using FL Dept of Revenue estimates with 4% growth annually

### **COLLABORATIVE MISSIONS UNITED IN CITIZEN SERVICE**

### **Environmental Protection**

- Alachua County Forever Land Acquisition Program
- **County Nature Preserves**





### **Parks and Open Space County Active Parks**

 ${\color{black}\bullet}$ 





## **ESSENTIAL LEVELS OF PROTECTION**

### The 30 x 30 Target

- Protecting 30% of land and water by 2030
- "the minimum commitment needed to protect essential ecosystem services and buffer against the worst impacts of climate change"
- Data now indicates that 30% will not be enough. And perhaps Jachua 50% of land and water by 2050 is the real goal.

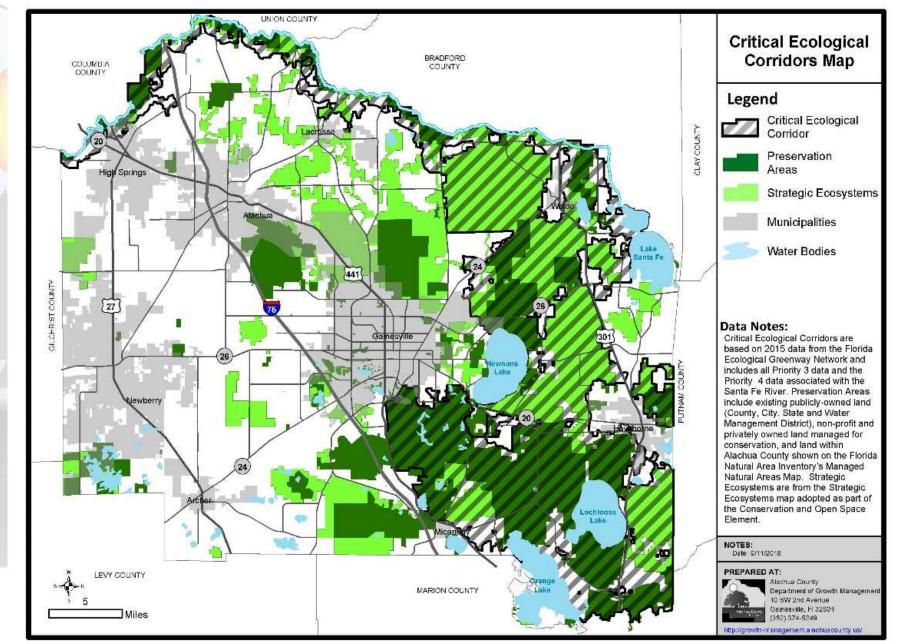
- All efforts must include:

  - Wetlands and Water Resources
  - Imperiled Species and Sites
- Diverse Habitats Agricultural Protection

Corridors

## ALACHUA COUNTY COMPREHENSIVE PLAN (2019-2040) Conservation and Open Space Element

**Goal** - To conserve, manage and restore or enhance the natural and human-related resources of Alachua county to ensure long-term environmental quality for the future.



## **CORRIDOR-BASED STRATEGY**

### Santa Fe River Corridor

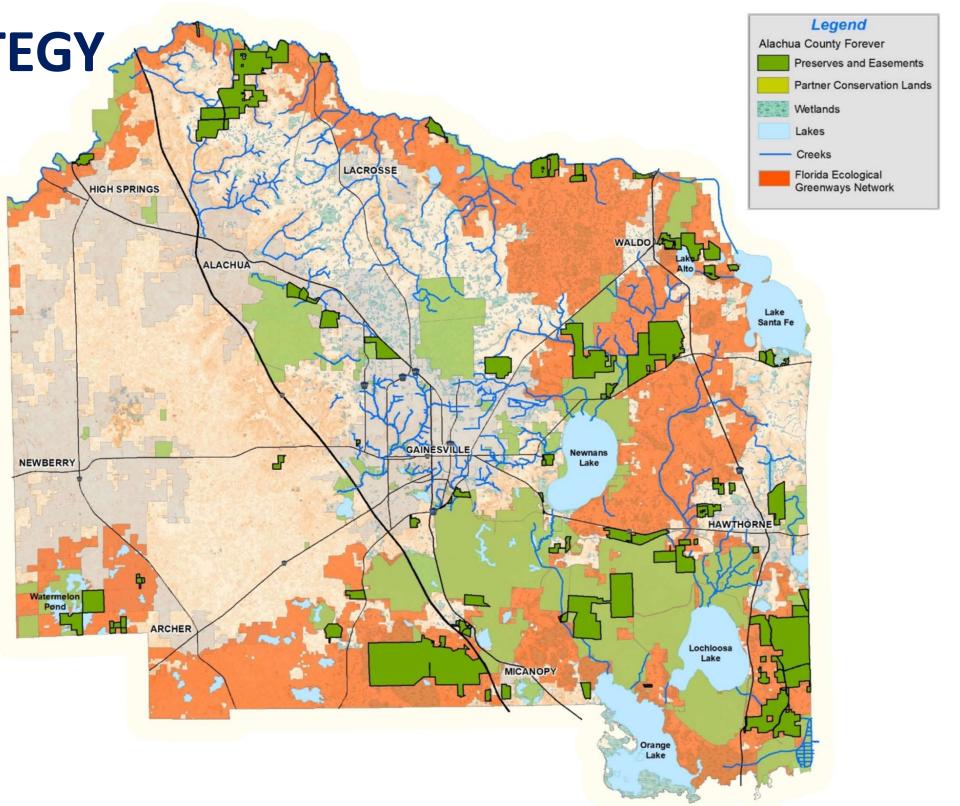
- Santa Fe River
- Hornsby Springshed
   Florida Wildlife Corridor
- Lakes Santa Fe and Alto
- Austin Cary Flatwoods
- Lochloosa Creek & Slough

### Southern Corridor

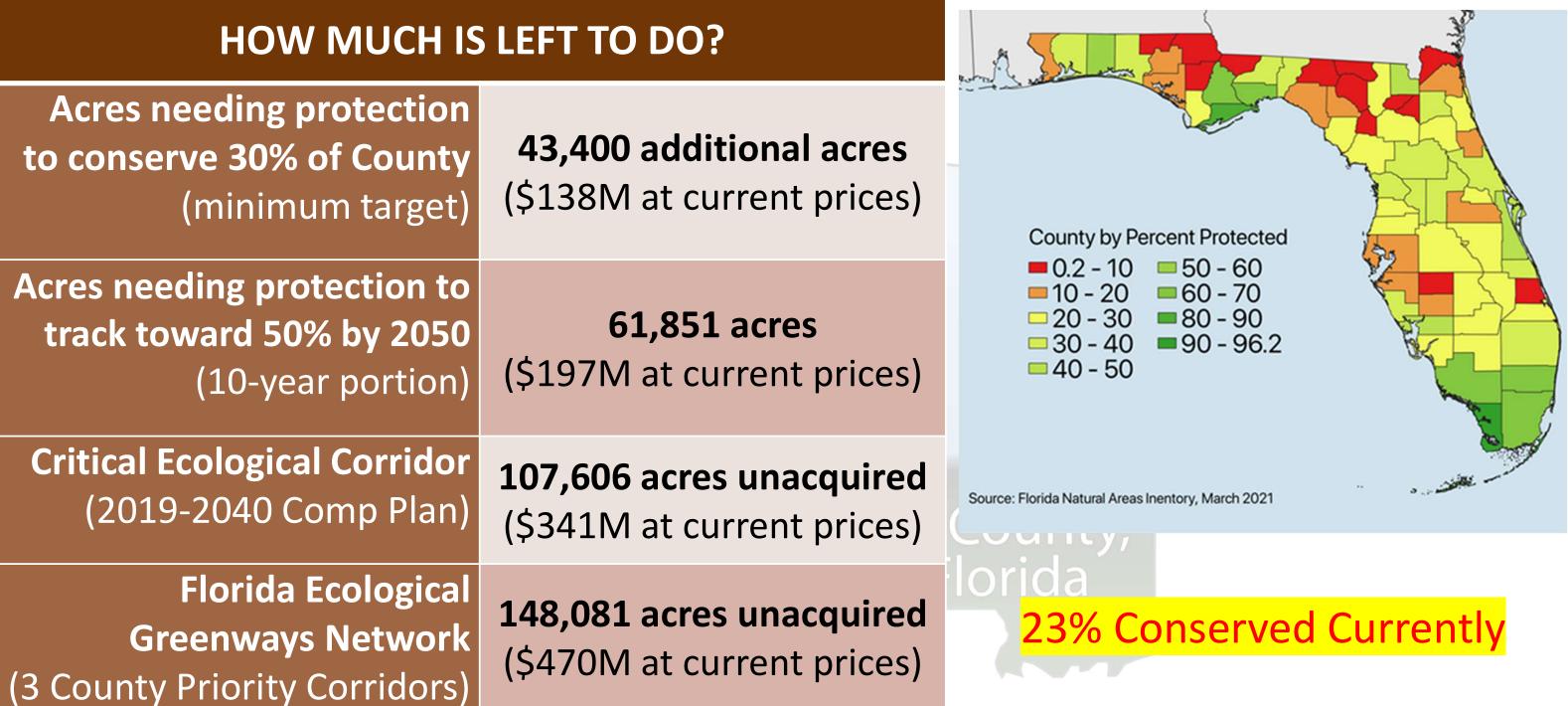
- Barr Hammock
- Watermelon Pond

### **Agriculture Protection Program**

- Strengthening all Corridors
- Water Quality & Recharge
- Local Food Production



## **FUTURE ACQUISITION OPPORTUNITIES**



## PRESERVE OPERATIONS/STEWARDSHIP

- **21 Distinct Preserves Managed by Staff = 23,025** acres
- 15 Conservation Easements Managed/Monitored = 4,717 acres
- 22 ACF Properties with Public Access (County and Partners)
- 13 Public Trailheads & 58 miles of Public Trails (County Managed)
- 1,200 Acres Prescribe Burned Annually
- 4,000 Acres Invasive Plant Management Annually
- Base Operational Costs = \$31.50/acre (general fund)
- Average Annual Land Management costs = \$66/acre (includes staff)







## **CRITICAL OPERATIONAL PRIORITY**

18

## **Office and Field Support Facility**:

Uniting Staff and Equipment in one location.

### **STEPS COMPLETED:**

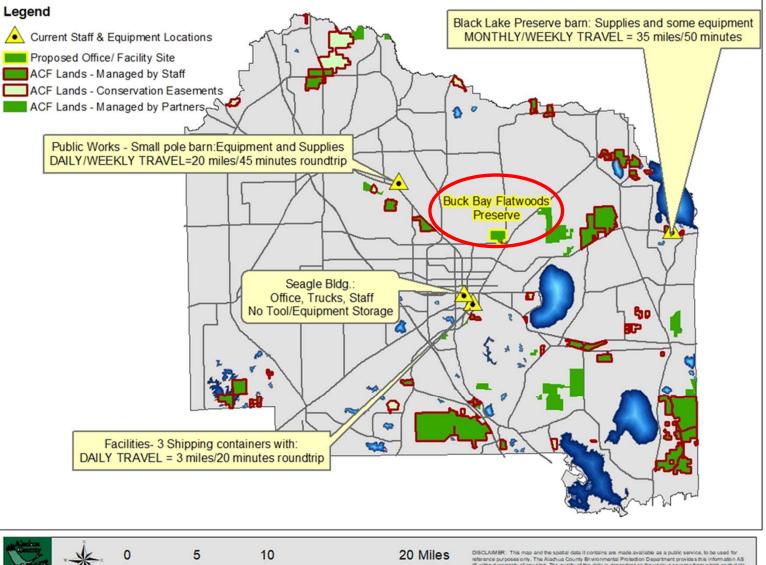
- Site Identified at Buck Bay Preserve
- Working with Facilities Management on **Design and Implementation**

### **REMAINING SUPPORT NEEDS:**

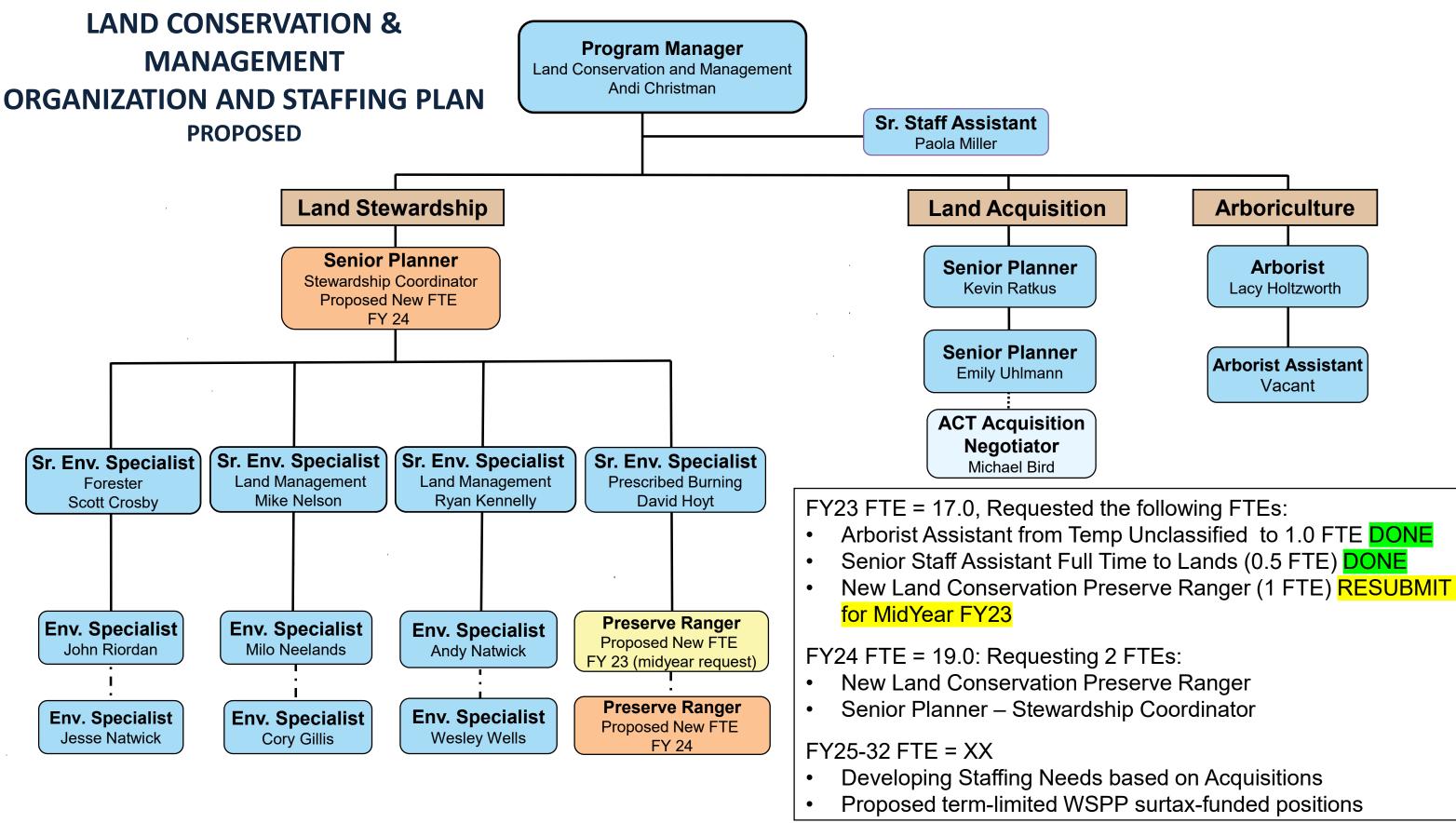
Motion supporting use of surtax funds for facility design and construction.







ISOLAMERE: This map and the spatial data it contains are made available as a pub terance purposes only. The Alachua County Environmental Protection Department y without warranty of any kind. The quality of the data is dependent on the various so



## **CONSERVATION LANDS FUNDING PRIORITIES (WSPP)**

### Land Acquisition Costs (Range\* = \$138M to \$531M) \*assuming current prices

20

### **10-Year WSPP Timeline**

- \$138M = Minimum for the essential protection of 30% of County.
- \$196M = The 10-Year WSPP surtax portion of a 50% by 2050 timeline, including broader Agriculture Protection Program

### The FOREVER in Alachua County Forever (2032 onward)

- \$340M = Critical Ecological Corridor protection (2019-2040 Comprehensive plan)
- \$470M = Protection of 3 Key FEGN Corridors a County
- **\$531M** = Protection of 50% of the County by 2050 (27-year timeline)





## **CONSERVATION LANDS FUNDING PRIORITIES (WSPP)**

- **Operational/Preserve Stewardship Costs** (up to 5% of funding/**\$8.4M**) •
  - Initial Preserve Stewardship Improvements
  - Surtax term-based staff positions
- Preserve Infrastructure Costs
  - Office and Field Support Facility (est. \$2.3M design and construction)
  - Public Recreational Infrastructure Design and Construction (\$3M)
- Agriculture Protection Program
  - Study: Year 1-2
  - Staff/Contracts for Implementation, Advisory Board, Process
  - Acquisition of Easements: Year 3-10

Ioria



FOREVER

### **POTENTIAL WSPP SURTAX PERCENTAGE SPLITS\***

TOT	AL	Per Year		
\$	169,484,068	\$	1	
\$	18,831,563	\$		
\$	160,068,286	\$	1	
\$	28,247,345	\$		
\$	150,652,505	\$	1	
\$	37,663,126	\$		
\$	141,236,723	\$	1	
\$	47,078,908	\$		
	<ul> <li>\$</li> <li>\$&lt;</li></ul>	\$ 18,831,563 \$ 160,068,286 \$ 28,247,345 \$ 28,247,345 \$ 150,652,505 \$ 37,663,126 \$ 141,236,723	\$       169,484,068       \$         \$       18,831,563       \$         \$       18,831,563       \$         \$       160,068,286       \$         \$       28,247,345       \$         \$       28,247,345       \$         \$       37,663,126       \$         \$       37,663,126       \$         \$       141,236,723       \$	

\* Estimates provided by OMB, projections using FL Dept of Revenue estimates with 4% growth annually

- 16,948,407 1,883,156
- 16,006,829 2,824,734
- 15,065,250 3,766,313
- 14,123,672 4,707,891

## **RECOMMENDED ACTIONS**

- Approve implementation of the 10-year Land Conservation and Management Plan and strategies as presented.
- Authorize funding, planning, and construction of the combined field support and office facility for the Land Conservation Program using WSPP surtax funds.
- Provide direction and guidance to staff on the percentage split of WSPP infrastructure surtax proceeds to be dedicated to conservation lands and active parks for the 10-year surtax beginning January 1, 2023 and ending December 31, 2032. Alachua County,
- Provide guidance to staff on whether or not surtax proceeds can be used for operations and maintenance costs, including staff.

